

Key Messages

- Significant snowfall for the North Central Mountains late tonight into Sunday morning.
- Snow likely for the Urban Corridor and NE Colorado Plains Saturday afternoon into Sunday midday.
- Much colder temperatures expected Saturday through Monday.

NEW

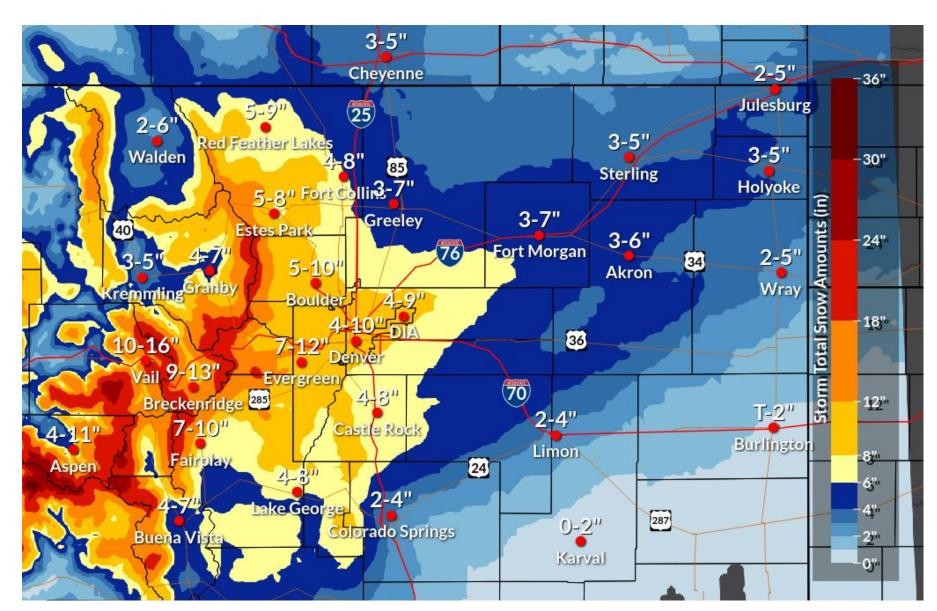
What Has Changed

A Winter Storm Watch covers the Denver Metro and parts of the foothills including **Boulder and Evergreen.**

Next Scheduled Update

• Saturday AM





Most Likely Snowfall Totals

October 27, 2023 3:06 PM



Heavy Snow in the High Country

Midnight Tonight until Noon Sunday

Warning Details



Snow will spread into the north central mountains late tonight and continue through noon Sunday.



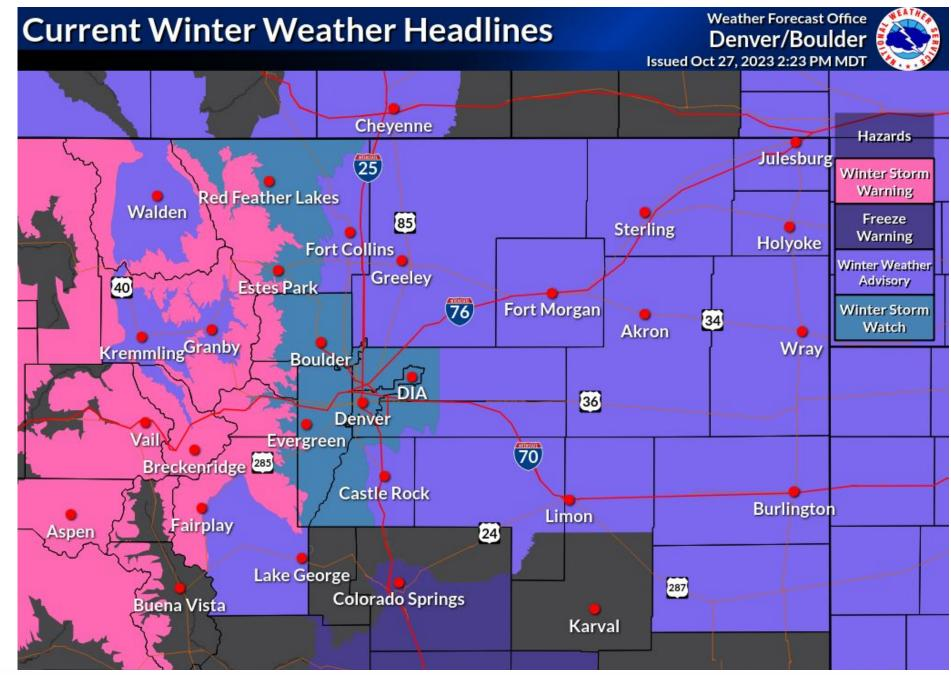
The heaviest snow is expected Saturday evening through Sunday morning.

Quick Forecast

- Snow and cold expected for the lower elevations Saturday into Sunday.
- Temperatures will be cold enough for snow to accumulate on roads and surfaces.
- Hazardous travel conditions are possible across I-70 & I-25.



National Oceanic and Atmospheric Administration U.S. Department of Commerce



October 27, 2023



Expected Winter Weather Impacts

Saturday - Sunday

	Sat, Oct 28 - 12 AM	Sat, Oct 28 - 6 AM	Sat, Oct 28 - 12 PM	Sat, Oct 28 - 6 PM	Sun, Oct 29 - 12 AM	Sun, Oct 29 - 6 AM	Sun, Oct 29 - 12 PM
Denver Metro Denver, Boulder, Aurora, Centennial							
Foothills Between 6,000 and 9,000ft							
Palmer Divide Castle Rock, Larkspur, Elizabeth							
Northeast Plains Fort Morgan, Akron, Limon, Sterling							
I-70 Mtn Corridor Genesee, Georgetown, EJMT, Dillon							
South Park							



October 27, 2023 3:06 PM

This outlook depicts timing and magnitude of potential impacts to local travel and infrastructure from snowfall rates and/or amounts, blowing snow, ice, and cold temperatures.

Potential aggravating factors such as time of day, pre-existing conditions, and holiday travel periods are also taken into consideration.

Extreme



Much Colder this Weekend

Temperature Forecast (°F)															
	10/	10/27 10/28				10/29			10/30						
	Fri		Sat			Sun			Mon						
	12pm	6pm	12am 6am 12pm 6pm			12am 6am 12pm 6pm			12am 6am 12pm 6pm				Maximum		
Boulder	39	43	35	31	29	24	22	20	25	24	12	15	40	34	43
Breckenridge	42	37	31	32	33	29	20	16	25	22	4	7	33	26	42
Castle Rock	46	45	33	30	32	26	22	19	21	18	13	12	38	31	46
Denver	42	47	36	32	29	26	23	21	24	21	12	13	39	36	47
Estes Park	45	42	33	30	31	20	15	11	22	17	2	3	35	26	45
Evergreen	42	40	30	28	29	20	16	12	18	15	5	8	34	29	42
Fort Collins	36	42	33	31	28	24	21	19	26	23	10	11	39	32	42
Ft. Morgan	39	46	32	28	28	23	21	19	27	25	14	11	39	36	46
Greeley	37	45	33	29	28	26	24	23	28	25	14	10	36	37	45
Julesburg	35	37	26	22	27	25	21	17	28	25	13	10	37	39	39
Kremmling	47	45	32	31	39	34	23	18	27	24	6	-2	30	29	47
Limon	44	43	28	26	32	22	17	14	22	22	17	8	42	35	44
Longmont	39	45	35	32	28	25	22	21	26	24	12	12	37	35	45
Sterling	37	41	29	24	22	22	21	17	28	25	13	12	38	37	41
Walden	43	40	29	28	35	23	15	8	18	13	-2	-5	27	24	43
-80 -55 -50 -45 -40 -35 -30 -25 -20 -15 -10 -5 0 5 10 15 20 25 30 35 40 45 50 55 80 85 70 75 80 85 90 95 100 105 110 115 120 140 Temperature Forecast (°F)															

Created: 10 am MDT Fri 10/27/2023



October 27, 2023 3:06 PM



Forecast Confidence


Timing



Snowfall Amounts

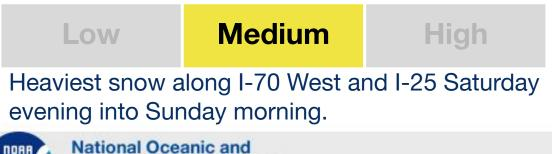
Atmospheric Administration

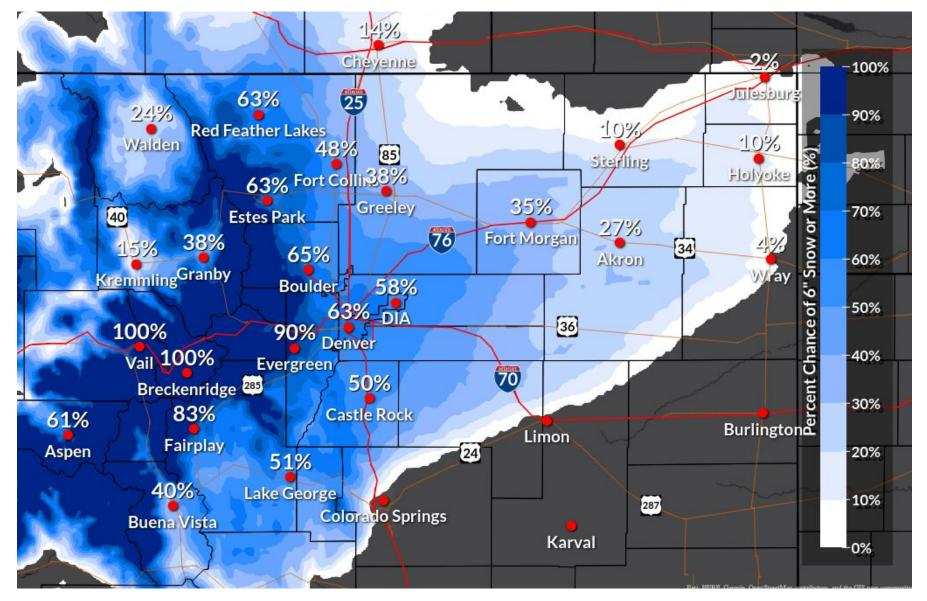
U.S. Department of Commerce



parts of the foothills. Light to moderate snow will occur across the urban corridor & plains but actual totals under snow bands may vary considerable.

Impacts



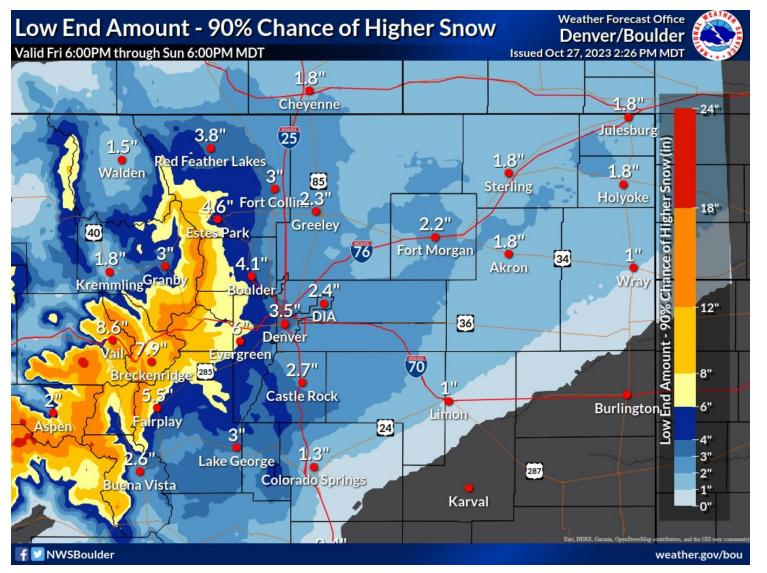


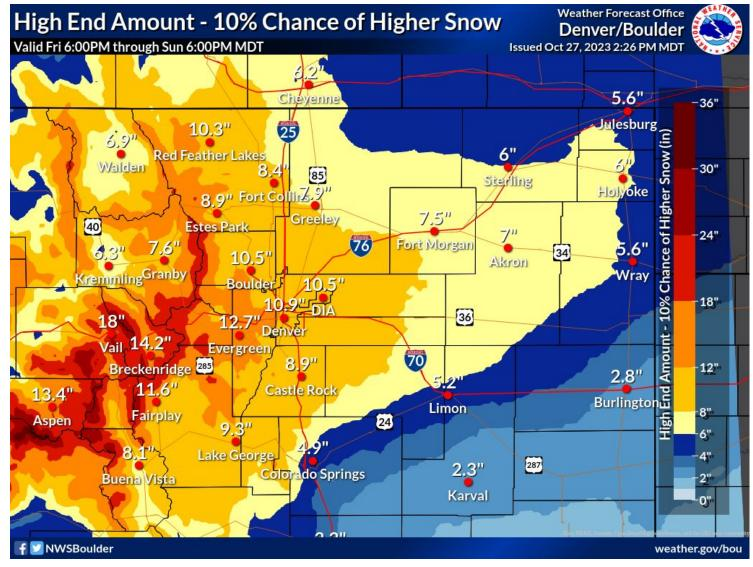
Probability of 6" of Snow or More

October 27, 2023 3:06 PM



Low & High End Forecast Amounts





1 in 10 Chance (10%) High End Amount

9 in 10 Chance (90%) Low End Amount



National Oceanic and **Atmospheric Administration** U.S. Department of Commerce

October 27, 2023 3:06 PM

14 to Va<mark>21</mark> ass

15 to 21" Eisenhower Tunnel

in 11 Silverthorne

11,100ft

i u 12" Georgetown 1 7 u 10" Idaho Springs

SNOW FORECAST Friday PM – Sunday PM Issued: 3:04 PM | October 27, 2023

6 to 12"

Golden

7 to 12" Genesee

VEST EAST

NWS Denver/Boulder

WEATHER.GOV/BOU



5 to 11" Denver

2 to 4"

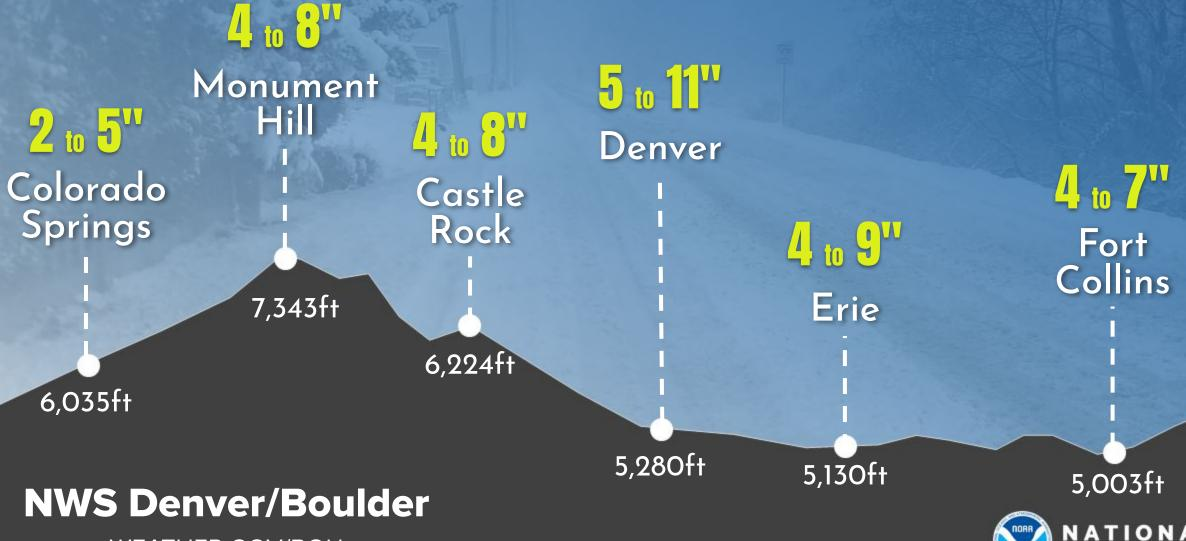
Limon

5,300ft AL WEATHER SERVICE d atmospheric administration



SNOW FORECAST Friday PM - Sunday PM

Issued: 3:05 PM | October 27, 2023



WEATHER.GOV/BOU



6,063ft

TIONAL WEATHER SERVICE ANIC AND ATMOSPHERIC ADMINISTRATION



Winter Safety Information



Winter Driving

Slow down and use caution if you must travel during this upcoming winter storm as road conditions can change quickly. Before you travel, pack a winter survival kit for your vehicle. If possible, consider altering your travel plans.



National Oceanic and Atmospheric Administration

October 27, 2023 3:06 PM





County Information

Click on the Links Below for Each County

Denver Metro Eastern Adams & **Arapahoe Counties Boulder County Clear Creek County Douglas County** Elbert County **Gilpin County** Grand County Jackson County Jefferson County

Larimer County Lincoln County Logan County Morgan County Park County Phillips County Sedqwick County Summit County Washington County Weld County



October 27, 2023 3:06 PM